Joint Bus Service

2023-24







Welcome

Dear Parents,

Welcome to the Joint Bus Service Guide for the 2023-24 academic year, which sets out the wide range of travel options available to students.

From September, and building on the enhancements this academic year, we will be making a number of changes to the Joint Bus Service.

- To simplify the fare structure for all parents, all stops have been placed in eight zones, depending on the distance travelled.
- Due to the nature of the network, different stops are served on the morning and afternoon services. However, when looking at the morning timetables, you are able to quickly see which stops are served on the afternoon services.
- In order to better reflect the cost of operation, the annual cost of the service will be divided between the three terms based on the number of travelling days (rather than three equal installments).

All bookings, and enquiries, can continue to be made on the JBS bookings website- jbs.vectare.co.uk. Vectare also remains on hand to assist with any operational queries that might arise.

We hope that you find this guide informative, but if there are any questions or queries, please do not hesitate to contact Vectare at jbs@vectare.co.uk.

Nicola McAvoy

Director of Finance and Operations – St Helen and St Katharine

Make/Review Your

Booking



Go to **jbs.vectare.co.uk** to locate your nearest stop and book ad-hoc or regular travel

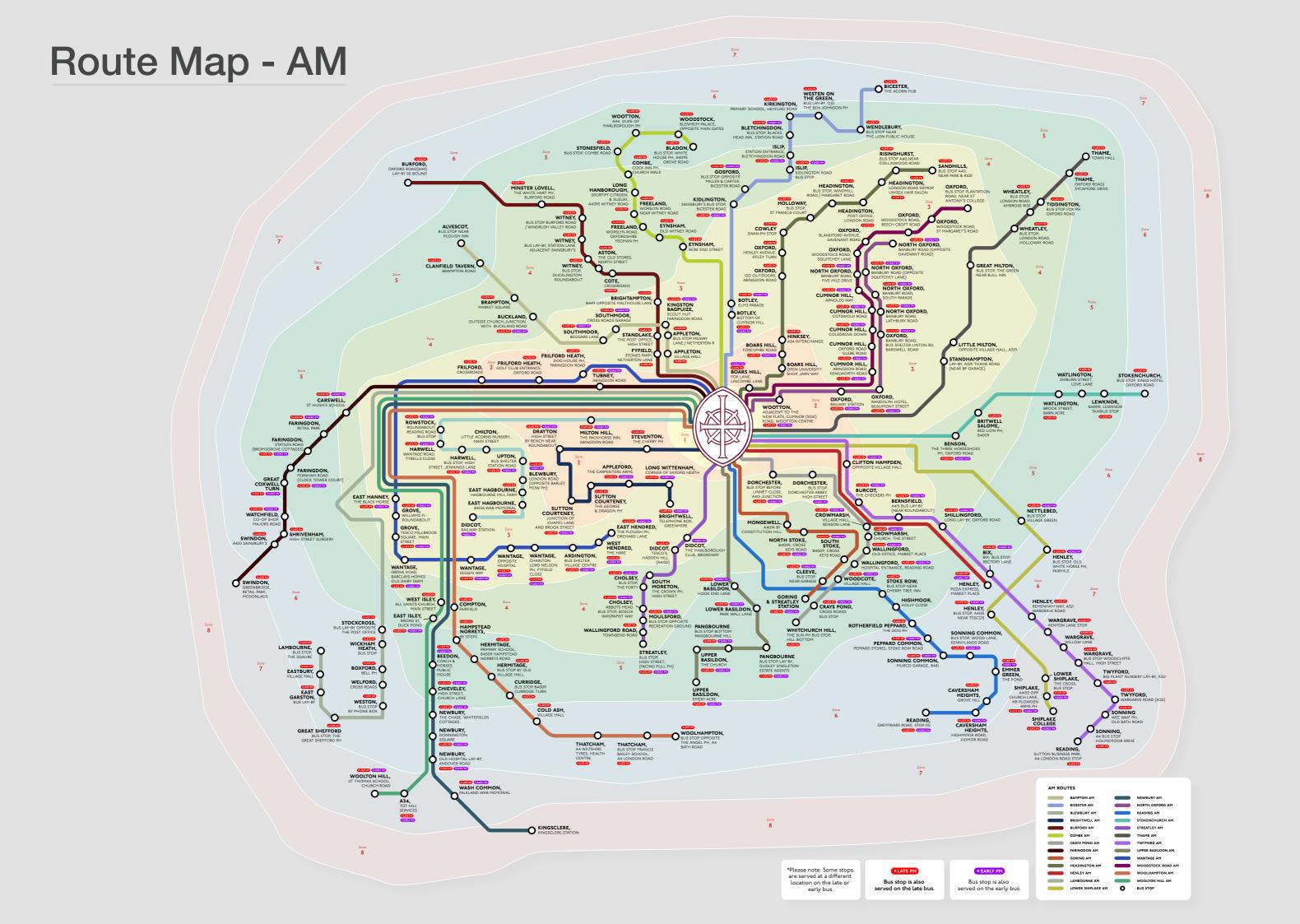
2

Make your booking and get instant confirmation

3

Contact our Transport Department via the website if you have any questions





Please note: Some stops are served at a different location on the late or



+ EARLY PM

Bus stop is also served on the early bus.

Bampton - AM (operated by Whites coaches)		
Stop	AM	Zone
Alvescot bus stop near Plough Inn +LATE PM	07:25	5
Clanfield, Clanfield Tavern, Bampton Road +LATE PM	07:28	5
Bampton, Market Square +LATE PM	07:30	4
Buckland, outside church, junction with Buckland Road +EARLYPM® +LATE PM®	07:45	4
Southmoor, Beggars Lane +LATE PM +EARLY PM	07:51	3
Southmoor, Cross Roads garage +LATE PM +EARLY PM	07:53	3
Kingston Bagpuize, scout hut, Faringdon Road +LATE PM +EARLY PM	07:54	3
Appleton bus stop Milway Lane/Netherton Road	08:00	3
Appleton, Village Hall	08:02	3
St Helen and St Katharine	08:20	-
Abingdon School, coach park	08:25	-

Bicester - AM (operated by Grayline coaches)		
Stop	AM	Zone
Bicester, The Acorn Pub +LATE PM	07:13	6
Wendlebury bus stop near The Lion Pub +LATE PM	07:16	5
Weston-on-the-Green, bus lay-by, opposite The Ben Johnson public house ◆LATE PM	07:21	5
Kirtlington, Kirtlington Primary School, Heyford Road	07:32	5
Bletchingdon bus stop, Blacks Head Inn, Station Road +LATE PM +EARLY PM	07:37	5
Islip, Station Entrance, Bletchingdon Road +LATE PM +EARLY PM	07:43	4
Islip, Kidlington Road bus stop +LATE PM +EARLY PM	07:45	4
Gosford bus stop opposite Miller & Carter, Bicester Road +LATE PM +EARLY PM	07:51	4
Kidlington Sainsbury's, Sainsbury's bus stop, Bicester Road +LATE PM +EARLY PM	07:53	4
Botley, Elms Parade +LATE PM +EARLY PM	08:03	3
Botley, bottom of Cumnor Hill +LATE PM +EARLY PM	08:04	3
Abingdon School, coach park	08:20	-
St Helen and St Katharine	08:25	-

Blewbury - AM (operated by Pearces coaches)		
Stop	АМ	Zone
Didcot , Railway Station + EARLY PM	07:20	3
East Hagbourne, B4016 War Memorial Stop +LATE PM	07:35	3
East Hagbourne, Hagbourne Mill Farm +LATE PM	07:37	3
Blewbury, London Road opposite Barley Mow public house +LATE PM +EARLY PM	07:40	3
Upton, bus shelter Station Road +LATE PM +EARLY PM	07:45	3
Chilton, Little Acorns Nursery, Main Street	07:47	3
Harwell bus stop, High Street, Jennings Lane +LATE PM +EARLY PM	07:50	3
Harwell, Wantage Road, Tyrells Close +LATE PM +EARLY PM	07:51	3
Rowstock roundabout, Reading Road bus stop +LATE PM +EARLY PM	07:53	3
Milton Hill, The Packhorse Inn, Abingdon Road +LATE PM +EARLY PM	07:55	2
St Helen and St Katharine	08:20	-
Abingdon School, coach park	08:25	-

Brightwell - AM (operated by Pearces coaches)		
Stop	AM	Zone
Brightwell, telephone box, Greenmere +LATE PM +EARLY PM	07:30	3
Long Wittenham, Corner of Saxons Heath	07:37	3
Appleford, The Carpenters Arms	07:43	2
Sutton Courtenay, The George & Dragon public house CLATE PM	07:46	2
Sutton Courtenay, junction of Chapel Lane and Brook Street +LATE PM +EARLY PM	07:47	2
Drayton, High Street by Halls Close (*EARLYPM*) (*LATE PM*)	07:50	2
Steventon, Cherry Tree public house CLATE PM	07:55	2
St Helen and St Katharine	08:20	-
Abingdon School, coach park	08:25	-

Burford - AM (operated by Whites coaches)		
Stop	AM	Zone
Burford, Oxford Road A40 lay-by SE bound +LATE PM	07:15	6
Minster Lovell, The White Hart public house, Burford Road +LATE PM	07:25	4
Witney bus stop Burford Road/Windrush Valley Road	07:26	4
Witney bus lay-by, Station Lane adjacent Sainsbury's +LATE PM	07:35	4
Witney bus stop, Ducklington roundabout	07:37	4
Aston, The Old stores, North Street +LATE PM	07:43	4
Cote, CrossRoads +LATE PM	07:45	4
Brighthampton, B4449 opposite Malthouse Lane CALATE PM	07:47	3
Standlake, The Post Office, High Street +LATE PM	07:54	3
Fyfield, Stones Farm, Netherton Lane +LATE PM	08:05	3
St Helen and St Katharine	08:20	-
Abingdon School, coach park	08:25	-

Combe - AM (operated by White coaches)		
Stop	AM	Zone
Bladon bus stop, White House public house, A4095 Grove Road CHATE PM	07:10	5
Woodstock, Blenheim Palace, opposite main gates +LATE PM	07:15	5
Wootton, A44, Duke of Marlborough public house *LATE PM	07:20	5
Stonesfield bus stop, Combe Road +LATE PM	07:23	5
Combe, Cock Inn public house, Church Walk *LATE PM	07:27	4
Long Hanborough, Sportiff Citroen & Suzuki, A4095 Witney Road	07:31	4
Freeland, Wroslyn Road, near Witney Road	07:33	4
Freeland, Wroslyn Road, Oxfordshire Yeoman public house	07:34	4
Eynsham, Witney Road , Old Witney Road +LATE PM	07:38	4
Eynsham, Acre End Street CLATE PM	07:40	4
Abingdon School, coach park	08:20	-
St Helen and St Katharine	08:25	-

Crays pond - AM (operated by Pearces coaches)		
Stop	AM	Zone
Whitchurch Hill, The Sun public house bus stop, Hill Bottom	07:22	5
Crays pond, CrossRoads bus stop +LATE PM +EARLY PM	07:25	5
Woodcote, Village Hall	07:30	5
Wallingford, Hospital Entrance, Reading Road +LATE PM +EARLY PM	07:38	4
Wallingford, Old Post Office, Market Place	07:40	4
Crowmarsh, Church, The Street +LATE PM +EARLY PM	07:44	4
Crowmarsh, Village Hall, Benson Lane +LATE PM +EARLY PM	07:45	4
Dorchester bus stop, Dorchester Abbey, High Street +EARLYPM	07:54	3
Dorchester bus stop before Linnet Close, A415 junction	07:56	3
Abingdon School, coach park	08:20	-
St Helen and St Katharine	08:25	-

Faringdon - AM (operated by Whites coaches)		
Stop	AM	Zone
Swindon bus stop, McDonald's Green Bridge	07:07	7
Swindon, bus lay-by, A420 Oxford Road near Sainsbury's •LATE PM	07:17	6
Shrivenham bus stop, High Street near Barrington Arms •LATE PM	07:22	6
Watchfield, Co-op Shop, Majors Road	07:30	6
Great Coxwell bus stop Coxwell Turn +LATE PM +EARLY PM	07:35	5
Faringdon, Coxwell Road, Clock Tower Court +LATE PM +EARLY PM	07:37	5
Faringdon, Station Road opposite Bromsgrove Cottages +LATE PM +EARLY PM	07:40	5
Faringdon, Waitrose, A417 Park Road	07:42	5
Carswell, St Hughs opposite Golf Club on A420 +LATE PM +EARLY PM	07:50	4
Tubney, Abingdon Road +LATE PM +EARLY PM	08:03	2
St Helen and St Katharine	08:20	-
Abingdon School, coach park	08:25	-

Goring - AM (operated by Whites coaches)		
Stop	AM	Zone
Goring & Streatley Station +LATE PM +EARLY PM	07:35	5
Cleeve bus stop near garage +LATE PM +EARLY PM	07:37	5
South Stoke, B4009, Cross Keys Road +LATE PM +EARLY PM	07:42	4
North Stoke, CrossRoads +LATE PM +EARLY PM	07:44	4
Mongewell, A4074 by Constitution Hill	07:48	4
Abingdon School, coach park	08:25	-
St Helen and St Katharine	08:30	-

Henley - AM (operated by Pearces coaches)		
Stop	AM	Zone
Henley, Pizza Express, Market Place +LATE PM +EARLY PM	07:35	6
Abingdon School, coach park	08:20	-
St Helen and St Katharine	08:25	-

Headington - AM (operated by Plastows coaches)		
Stop	AM	Zone
Sandhills bus stop A40, near Park & Ride	07:28	3
Risinghurst bus stop A40, near Collinwood Road +LATE PM	07:29	3
Headington, London Road Demop Unisex Hair Salon	07:33	3
Headington, Post Office, London Road +LATE PM	07:36	3
Headington bus stop, Windmill Road/Margaret Road ◆LATE PM	07:37	3
Holloway bus stop, St Francis Court +LATE PM	07:42	3
Cowley, Swan public house Stop +LATE PM	07:48	3
Iffley Turn, Henley Avenue, Iffley Turn +LATE PM	07:51	3
Oxford, Go Outdoors, Abingdon Road +LATE PM	07:58	3
Hinksey, Hinksey, A34 interchange	08:05	2
Boars Hill, Foxcombe Road, Oxford Road +LATE PM +EARLY PM	08:06	2
Boars Hill, Open University stop, Jarn Way	08:08	2
Boars Hill, Fox Lane, Lincombe Lane	08:10	2
St Helen and St Katharine	08:20	-
Abingdon School, coach park	08:25	-

Lambourn - AM (operated by Baileys o	coaches)	
Stop	AM	Zone
Lambourn bus stop, The Square +LATE PM	07:15	6
Eastbury, Village Hall +LATE PM	07:20	6
East Garston, bus lay-by +LATE PM	07:23	6
Great Shefford bus stop, The Great Shefford public house *LATE PM	07:28	6
Weston bus stop by Phonebox	07:32	6
Welford, CrossRoads +LATE PM	07:35	6
Boxford, The Bell public house +LATE PM	07:39	6
Wickham Heath bus stop +LATE PM	07:43	6
Stockcross, bus lay-by opposite the Post Office CHATE PM	07:45	6
St Helen and St Katharine	08:20	-
Abingdon School, coach park	08:25	_

Lower Shiplake - AM (operated by Baileys coaches)		
Stop	AM	Zone
Shiplake College	07:19	7
Shiplake, A4155 Opp Church Lane, Near Plowden Arms public house +LATE PM +EARLY PM	07:22	7
Lower Shiplake, Cross bus stop, Adj Station Road +LATE PM +EARLY PM +EARLY PM	07:27	7
Henley bus stop, A4155 Near Tescos +LATE PM +EARLY PM	07:29	6
Henley bus stop Bowling Court, Fairmile	07:33	6
Nettlebed bus stop, Village Green	07:42	5
Abingdon School, coach park	08:20	-
St Helen and St Katharine	08:25	-

*Please note: Some stops are served at a different location on the late or early bus.

Bus stop is also served on the late bus.



Newbury - AM (operated by Baileys coaches)		
Stop	AM	Zone
Kingsclere, Kingsclere Square	07:10	8
Washcommon, Falkland War Memorial (+LATE PM) (+EARLY PM)	07:25	7
Newbury, Old Hospital lay-by, Andover Road +LATE PM +EARLY PM	07:30	6
Donnington, Donnington Square +LATE PM +EARLY PM	07:35	6
Donnington, The Chase, Whitefields Cottages +LATE PM +EARLY PM	07:37	6
Chieveley, High Street, Church Lane +LATE PM +EARLY PM	07:45	5
Beedon, coach & Horses public house +LATE PM +EARLY PM	07:50	5
St Helen and St Katharine	08:20	-
Abingdon School, coach park	08:25	-

North Oxford - AM (operated by Plastows coaches)		
Stop	АМ	Zone
North Oxford, Banbury Road opposite Davenant Road +LATE PM +EARLY PM	07:37	3
North Oxford, Banbury Road opposite Squitchey Lane	07:39	3
North Oxford, Banbury Road South Parade +LATE PM +EARLY PM	07:41	3
North Oxford, Banbury Road, Lathbury Road	07:43	3
Oxford, Banbury Road, bus shelter Linton Road, Bardwell Road	07:45	3
Oxford, Banbury Road bus stop between Park Town, Norham Road	07:47	3
Oxford, Randolph Hotel, Beaumont Street +LATE PM +EARLY PM	07:50	3
Oxford, Ox statue, Oxford Railway Station +LATE PM +EARLY PM	07:54	3
Wootton, adjacent to the new flats, Cumnor side Road, Wootton Centre +LATE PM +EARLY PM	08:05	3
St Helen and St Katharine	08:20	-
Abingdon School, coach park	08:25	-

Reading - AM (operated by Whites coaches)		
Stop	AM	Zone
Reading, Reading Station, Greyfriars Road bus stop +LATE PM +EARLY PM	07:00	6
Caversham Heights, Highmoor Road, Kidmor Road +LATE PM +EARLY PM	07:10	6
Caversham Heights, Grove Hill bus stop +LATE PM	07:12	6
Emmer Green, pond bus stop	07:15	6
Sonning Common bus stop, Wood Lane, Kennylands Road +LATE PM +EARLY PM	07:20	6
Sonning Common, Murco garage, B481	07:22	6
Peppard Common, Peppard stores, Stoke Row Road +LATE PM +EARLY PM	07:24	6
Rotherfield Peppard, The Dog public house	07:29	6
Highmoor, Holly Close	07:32	5
Stoke Row bus stop near the Cherry Tree Inn *LATE PM	07:39	5
Abingdon School, coach park	08:20	-
St Helen and St Katharine	08:25	-

Stokenchurch - AM (operated by Plastows coaches)		
Stop	АМ	Zone
Stokenchurch bus stop, Kings Hotel, Oxford Road +LATE PM	07:19	6
Lewknor, B4009, Lewknor Taxis bus stop	07:29	5
Watlington, Shirburn Street, Love Lane	07:35	5
Watlington, Brook Street, Barn Acre	07:39	5
Britwell Salome, Red Lion public house, B4009 •LATE PM	07:42	4
Benson, The Three Horseshoes public house, Oxford Road +LATE PM +EARLY PM*	07:50	4
Abingdon School, coach park	08:20	-
St Helen and St Katharine	08:25	-

Streatley - AM (operated by Whites coaches)		
Stop	AM	Zone
Streatley bus stop, High Street facing Bull public house	07:20	4
Streatley, Wallingford Road, Townsend Road +LATE PM	07:22	4
Moulsford bus stop opposite recreation ground	07:25	4
Cholsey, Abbots Mead bus stop, Boscia Way/Papist Way +LATE PM +EARLY PM	07:30	4
Cholsey bus stop, The Forty +EARLYPM +EARLYPM	07:32	4
South Moreton, The Crown public house, High Street	07:40	4
Didcot, Tesco's, Hadden Hill A4130 C+LATE PM	07:50	3
Didcot, The Marlborough Club, Broadway + EARLY PM	07:53	3
Abingdon School, coach park	08:20	-
St Helen and St Katharine	08:25	-

Thame - AM (operated by Pearces coaches)		
Stop	АМ	Zone
Thame, Town Hall +LATE PM	07:20	5
Thame, Oxford Road/Sycamore Drive CLATE PM	07:21	5
Tiddington bus stop, Fox public house, Oxford Road CLATE PM	07:25	4
Wheatley bus stop, London Road, Ambrose Rise	07:30	4
Wheatley bus stop London Road, Holloway Road	07:32	4
Great Milton bus stop, The Green near Bull Inn	07:43	3
Little Milton, opposite Village Hall, A329	07:48	3
Stadhampton, lay-by, A329 Thame Road near BP garage	07:52	3
Abingdon School, coach park	08:20	-
St Helen and St Katharine	08:25	-

*Please note: Some stops are served at a different location on the late or early bus.

Bus stop is also served on the late bus. Bus stop is also served on the early bus.

Twyford - AM (operated by Baileys coaches)		
Stop	AM	Zone
Reading , Suttons business Park, A4 London Road Stop CLATE PM	07:00	7
Sonning, A4 bus stop, Holmemoor Drive	07:04	7
Sonning, Wee Waif pub, Old Bath Road	07:06	7
Twyford bus stop, Wargrave Road A321 +LATE PM	07:10	7
Twyford, Big Plant Nursery lay-by, A321 *LATE PM	07:12	7
Wargrave bus stop, Woodclyffe Hall, High Street •LATE PM	07:15	7
Wargrave bus stop, Willow Lane	07:16	7
Wargrave, A321 Kenton Lane bus stop +LATE PM	07:17	7
Henley, Remenham Row, A321 Wargrave Road	07:25	7
Bix bus stop A4130 Rectory Lane +LATE PM +EARLY PM	07:31	6
Shillingford, long lay-by, Oxford Road +LATE PM +EARLY PM	07:49	3
Berinsfield, A415 bus lay-by near roundabout +LATE PM +EARLY PM	07:53	3
Burcot, Chequers public house +LATE PM +EARLY PM	07:57	3
Clifton Hampden bus stop opposite Village Hall +LATE PM +EARLY PM	08:01	2
Abingdon School, coach park	08:20	-
St Helen and St Katharine	08:25	-

Upper Basildon - AM (operated by Baileys coaches)		
Stop	AM	Zone
Upper Basildon, Emery Acre +LATE PM +EARLY PM	07:20	5
Upper Basildon, The Church +LATE PM +EARLY PM	07:23	5
Pangbourne bus stop bottom of Pangbourne Hill +LATE PM +EARLY PM	07:27	5
Pangbourne bus stop, lay-by, Dudley Singleton Estate Agents +LATE PM +EARLY PM	07:29	5
Lower Basildon, Park Wall Lane +LATE PM +EARLY PM	07:33	5
Lower Basildon, Hook End Lane +LATE PM +EARLY PM	07:35	5
St Helen and St Katharine	08:20	-
Abingdon School, coach park	08:25	-

Woodstock Road - AM (operated by Whites coaches)		
Stop	AM	Zone
Oxford bus stop Plantation Road, near St Antony's College	07:39	3
Oxford, Woodstock Road, St Margarets Road	07:40	3
Oxford, Woodstock Road, Beech Croft Road	07:42	3
Oxford, Blandford Avenue, Davenant Road	07:43	3
Oxford, Woodstock Road, Squitchey Lane	07:44	3
North Oxford, Banbury Road, Five Mile Drive +LATE PM +EARLY PM	07:48	3
Cumnor Hill, Arnolds Way +LATE PM +EARLY PM	08:02	3
Cumnor Hill, Cotswold Road +LATE PM +EARLY PM	08:03	3
Cumnor Hill, Colegrove Down +LATE PM +EARLY PM	08:04	3
Cumnor Village, Oxford Road, Glebe Road	08:05	3
Cumnor Village, Abingdon Road, Kenilworth Road +LATE PM +EARLY PM	08:06	3
St Helen and St Katharine	08:20	-
Abingdon School, coach park	08:25	-

Woolhampton - AM (operated by Baileys coaches)		
Stop	AM	Zone
Woolhampton bus stop opposite The Angel public house, A4 Bath Road CLATE PM	07:15	6
Thatcham bus stop Francis Bailey School, A4 London Road +LATE PM	07:25	6
Thatcham, A4, Wiltshire Tyres, Health Centre	07:27	6
Cold Ash, Village Hall +LATE PM	07:33	6
Curridge bus stop B4009 Curridge Turn •LATE PM	07:38	5
Hermitage bus stop by Old Village Hall	07:33	5
Hermitage, Hermitage Primary School, B4009 Hampstead Norreys Road	07:42	5
Hampstead Norreys, by steps +LATE PM	07:45	5
Compton, Fairfield +LATE PM	07:50	4
St Helen and St Katharine	08:20	-
Abingdon School, coach park	08:25	-

Wantage - AM (operated by Baileys coaches)	
Stop	AM	Zones
East Hendred, The Plough public house, Orchard Lane +LATE PM +EARLY PM	07:27	3
West Hendred, The Hare +LATE PM +EARLY PM	07:30	3
Ardington, bus shelter, village centre +LATE PM +EARLY PM	07:32	3
Wantage, The Lord Nelson public house, Charlton Road *LATE PM *EARLY PM	07:40	3
Wantage, Opposite Hospital +LATE PM +EARLY PM	07:41	3
Wantage, Seesen Way +LATE PM +EARLY PM	07:43	3
Wantage, Grove Road, Holmes Old Dairy Farm	07:45	3
Grove, Tesco, Millbrook Square, Main Street +LATE PM +EARLY PM	07:48	3
Grove, Williams roundabout +LATE PM +EARLY PM	07:50	3
East Hanney, The Black Horse public house +LATE PM +EARLY PM	07:55	3
Frilford, Frilford CrossRoads +LATE PM	08:00	2
Frilford, Golf Club Entrance, Oxford Road +LATE PM	08:05	2
Frilford, Dog House public house, Faringdon Road *LATE PM	08:07	2
Frilford, Dog House public house, Faringdon Road •LATE PM	08:07	2
St Helen and Katharine	08:20	-
Abingdon School, coach park	08:25	-

Woolton Hill - AM (operated by Baileys coaches)		
Stop	AM	Zones
Woolton Hill, St Thomas School, Church Road +LATE PM +EARLY PM	07:25	7
Tothill, A34 Tot Hill Services +LATE PM +EARLY PM	07:35	7
East IIsley, Broad Street, Duck pond +LATE PM +EARLY PM	07:55	4
West Ilsley, All Saints Church, Main Street	08:00	4
St Helen and St Katharine	08:20	-
Abingdon School, coach park	08:25	-

*Please note: Some stops are served at a different location on the late or early bus.

Bus stop is also served on the late bus.

Bus stop is also served on the early bus.

Shuttle

Students from The Unicorn and The Manor Preparatory School are able to use the Joint Bus Service in the same way as students from both St Helen and St Katharine and Abingdon School. In order to allow students to travel a shuttle service operates between St Helen and St Katharine and the two schools. Please see the timetables below.

Unicorn Shuttle (operated by Pearces coaches)		
Stop	AM	PM
St Helen and St Katharine	08:35	16:15
The Unicorn School	08:30	16:10

Manor Shuttle (operated by Wahites coaches)		
Stop	AM	PM
St Helen and St Katharine	08:35	16:15
The Manor Preparatory School	08:30	16:10

Students from both schools are met by staff from their respective schools each morning when alighting the service. They are then transferred onto the shuttle service and taken to school. In the evening, the shuttles depart from the respective schools and are transferred onto coaches at 16:15 from St Helen and St Katharine.

Please note that whilst the shuttle services are chaperoned, the main school bus routes are not.

Route

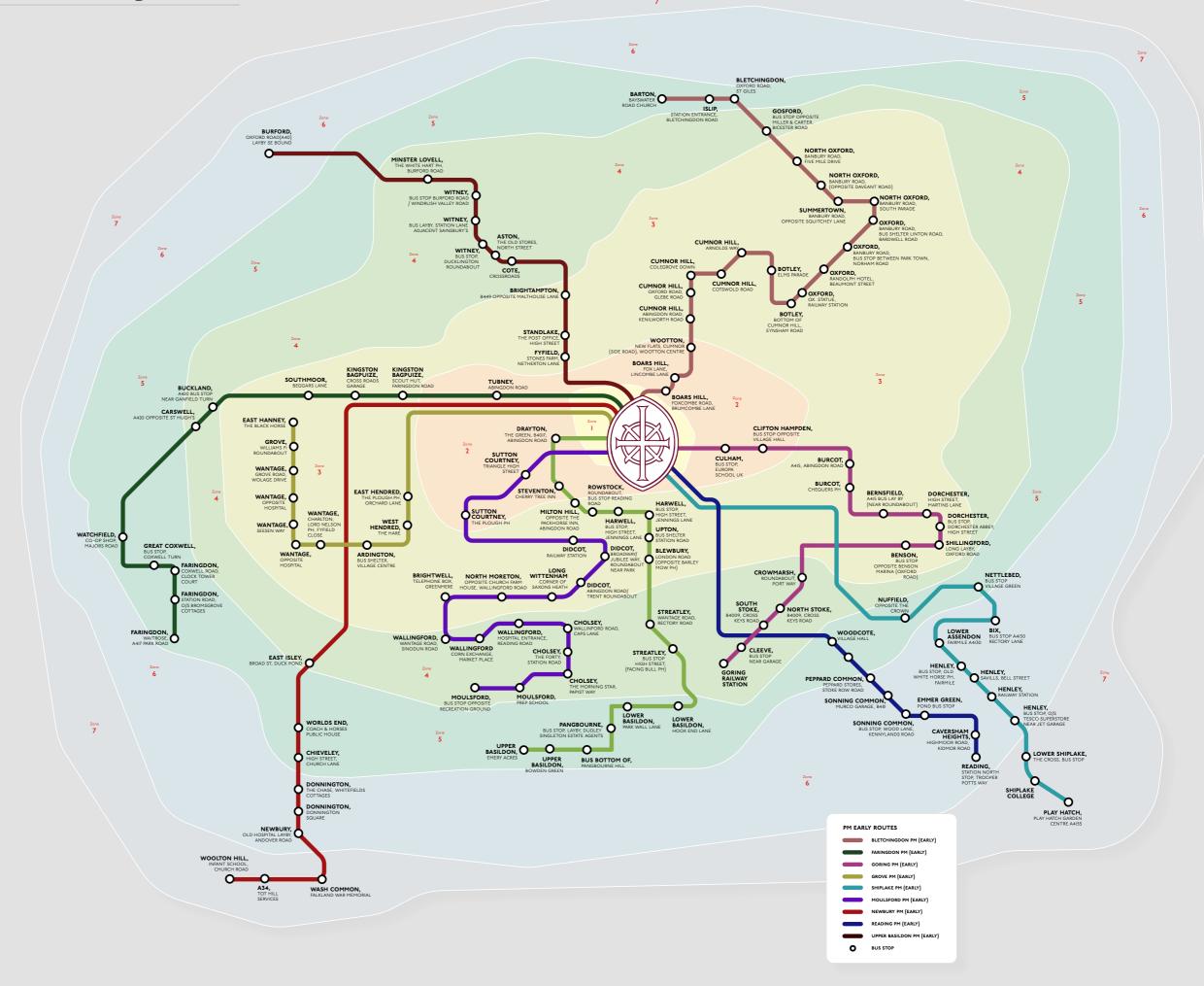
Availability

Due to the different lengths of each school's day and to manage capacities, there are certain restrictions for each school on which service can be used in the afternoon.

	АМ	Early PM (16:20)	Late PM (17:20)
Abingdon School	②	×	Ø
St Helen and St Katharine	②	©	Ø
The Manor Preparatory School	②	•	×
The Unicorn School	②	•	×



Route Map - Early PM



Timetable - Early PM (16:20)

Bletchingdon - Early PM (operated by Plastows coaches)		
Stop	Early PM	Zone
St Helen and St Katharine	16:20	-
Boars Hill, Foxcombe Road, Brumcombe Lane	16:28	2
Boars Hill, Fox Lane, Lincombe Lane	16:29	2
Wootton, new flats, Cumnor (side) Road, Wootton Centre	16:30	2
Cumnor village, Abingdon Road, Kenilworth Road	16:35	3
Cumnor village, Oxford Road, Glebe Road	16:36	3
Cumnor Hill, Colegrove Down	16:37	3
Cumnor Hill, Cotswold Road	16:37	3
Cumnor Hill, Arnolds Way	16:38	3
Cumnor Hill, bottom of Cumnor Hill, Eynsham Road	16:39	3
Botley, Elms Parade	16:40	3
Oxford, Ox statue, Oxford Railway Station	16:47	3
Oxford, Randolph House Hotel, Beaumont Street	16:52	3
Oxford, Banbury Road bus stop between Park Town, Norham Road	16:56	3
Oxford, Banbury Road, bus shelter Linton Road, Bardwell Road	16:58	3
North Oxford, Banbury Road South Parade	17:04	3
North Oxford, Banbury Road opposite Squitchey Lane	17:06	3
North Oxford, Banbury Road opposite Davenant Road	17:08	3
North Oxford, Banbury Road, Five Mile Drive	17:12	3
Gosford, bus shelter, Kings Arms public house, Bicester Road	17:25	4
Bletchingdon, Oxford Road, St Giles	17:30	5
Islip, station entrance, Bletchingdon Road	17:34	5
Barton, Bayards Hill primary school, Bayswater Road	17:39	5

Faringdon - Early PM (operated by Whites coaches)		
Stop	Early PM	Zone
St Helen and St Katharine	16:20	-
Tubney, Abingdon Road	16:30	2
Kingston Bagpuize, scout hut, Faringdon Road	16:35	3
Southmoor, Cross Roads garage	16:41	3
Southmoor, Beggars Lane	16:42	3
Buckland, A420 bus stop near Gainfield Turn	16:44	4
Carswell, A420 opposite St Hugh's	16:49	4
Watchfield, Co-op Shop, Majors Road	17:01	5
Great Coxwell bus stop Coxwell Turn	17:04	5
Faringdon, Coxwell Road, Clock Tower Court	17:05	5
Faringdon, Station Road, opposite Bromsgrove Cottages	17:07	5
Faringdon, Waitrose, A417, Park Road	17:09	5

Goring - Early PM (operated by Pearces coaches)		
Stop	Early PM	Zone
St Helen and St Katharine	16:20	-
Culham bus stop, Europa School UK	16:30	2
Clifton Hampden bus stop opposite Village Hall	16:35	2
Burcot, A415 Abingdon Road, Burcot Farm Turn	16:39	3
Burcot, Chequers public house	16:40	3
Berinsfield, A415 bus lay-by near roundabout	16:41	3
Dorchester bus stop, Dorchester Abbey, High Street	16:42	3
Shillingford, long lay-by, Oxford Road	16:48	3
Benson bus stop opposite Benson Marina Oxford Road	16:53	3
Crowmarsh, roundabout, Port Way	16:58	4
North Stoke, CrossRoads	17:03	4
South Stoke, B4009, Cross Keys Road	17:06	4
Cleeve bus stop near garage	17:10	4
Goring, Railway Station	17:15	4

Grove - Early PM (operated by Whites coaches)		
Stop	Early PM	Zone
St Helen and St Katharine	16:20	3
East Hendred, The Plough public house, Orchard Lane	16:36	3
West Hendred, The Hare public house	16:49	3
Ardington, bus shelter, village centre	16:40	3
Wantage The Lord Nelson public house, Charton Road	16:42	3
Wantage bus stop, Seesen Way	16:45	3
Grove, The Church, Main Street	16:52	3
East Hanney, bus shelter, Black Horse public house	17:00	3

Moulsford - Early PM (operated by Pearces coaches)		
Stop	Early PM	Zone
St Helen and St Katharine	16:20	-
Sutton Courtenay, Brook Street, opposite Chapel Lane	16:34	2
Sutton Courtenay, The Plough public house	16:36	2
Didcot, Railway Station	16:46	3
Didcot, Broadway/Jubilee Way roundabout near park	16:50	3
Didcot, Abingdon Road/Trent roundabout	16:51	3
Long Wittenham, Corner of Saxons Heath	16:53	3
North Moreton, opposite Church Farm House, Wallingford Road	16:59	3
Brightwell, telephone box, Greenmere	17:02	3
Wallingford, Wantage Road, Sinodun Road	17:06	4
Wallingford, Corn Exchange, Market Place	17:08	4
Wallingford, Hospital Entrance, Reading Road	17:10	4
Cholsey, Wallingford Road, Caps Lane	17:13	4
Cholsey, The Forty, Station Road	17:14	4
Cholsey, The Morning Star, Papist Way	17:16	4
Moulsford bus stop opposite recreation ground	17:20	4

Timetable - Early PM (16:20)

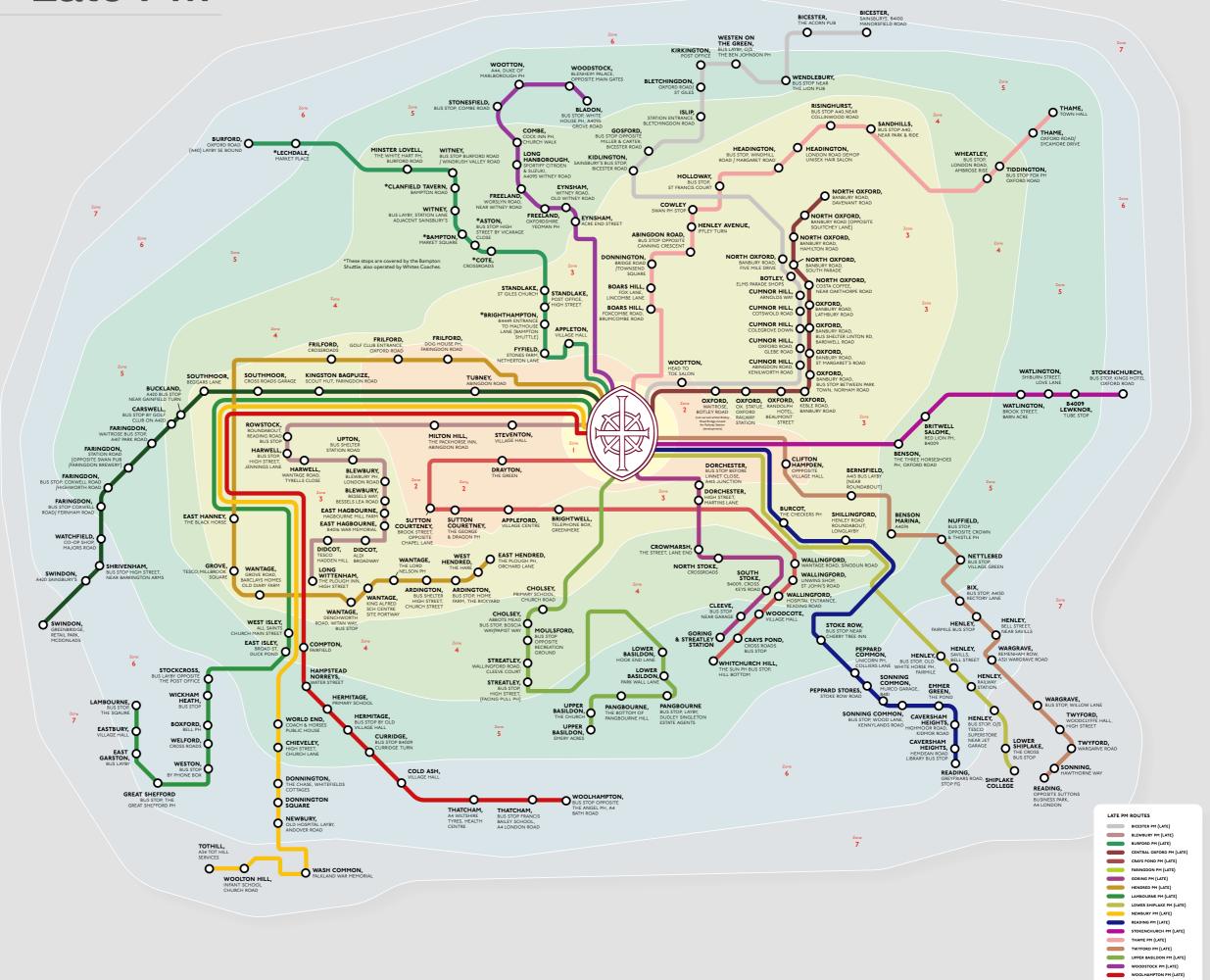
Newbury- Early PM (operated by Baileys coaches)		
Stop	Early PM	Zone
St Helen and St Katharine	16:20	-
East Ilsley, Broad Street, Duck pond	16:38	4
Worlds End, coach & Horses public house	16:44	5
Chieveley, High Street, Church Lane	16:48	5
Donnington, The Chase, Whitefields Cottages	16:59	6
Donnington, Donnington Square	17:00	6
Newbury, Old Hospital lay-by, Andover Road	17:08	6
Washcommon, Falkland War Memorial	17:12	7
Tothill, A34 Tot Hill Services	17:20	7
Woolton Hill Infant School, Church Road	17:25	7

Reading - Early PM (operated by Whites coaches)		
Stop	Early PM	Zone
St Helen and St Katharine	16:20	-
Woodcote, Village Hall	17:05	5
Peppard Common, Peppard stores, Stoke Row Road	17:19	6
Sonning Common, Murco garage, B481	17:23	6
Sonning Common bus stop, Wood Lane, Kennylands Road	17:25	6
Emmer Green, pond bus stop	17:30	6
Caversham Heights, Highmoor Road, Kidmor Road	17:35	6
Reading, Station North Stop, Trooper Potts Way	17:45	6

Shiplake - Early PM (operated by Baileys coaches)		
Stop	Early PM	Zone
St Helen and St Katharine	16:20	-
Nuffield bus stop opposite Crown & Thistle public house	16:50	5
Nettlebed bus stop, Village Green	16:55	5
Bix bus stop, A4130, Rectory Lane	16:58	6
Lower Assendon, Fairmile A4130	17:00	6
Henley bus stop, Old White Horse public house, Fairmile	17:03	6
Henley, Savills, Bell Street	17:05	6
Henley, Railway Station	17:08	6
Henley bus stop opposite Tesco Superstore near Jet garage	17:09	6
Lower Shiplake, The Cross bus stop	17:12	7
Shiplake College, near entrance to Shiplake College	17:15	7
Play Hatch, Play Hatch Garden Centre A4155	17:20	7

Upper Basildon - Early PM (operated by Pearces coaches)		
Stop	Early PM	Zone
St Helen and St Katharine	16:20	-
Drayton, The Green, B4017, Abingdon Road	16:30	2
Steventon, Cherry Tree public house	16:35	2
Milton Hill, opposite The Packhorse Inn, Abingdon Road	16:37	3
Rowstock, roundabout bus stop Reading Road	16:39	3
Harwell, Wantage Road, Tyrells Close	16:40	3
Harwell bus stop, High Street, Jennings Lane	16:42	3
Upton, bus shelter Station Road	16:49	3
Blewbury, London Road opposite Barley Mow public house	16:53	3
Streatley, Wantage Road, Rectory Road	17:04	4
Streatley bus stop, High Street facing Bull public house	17:06	4
Lower Basildon, Hook End Lane	17:11	5
Lower Basildon, Park Wall Lane	17:13	5
Pangbourne bus stop, lay-by, Dudley Singleton Estate Agents	17:17	5
Pangbourne bus stop bottom of Pangbourne Hill	17:21	5
Upper Basildon, The Church	17:27	5
Upper Basildon, Emery Acre	17:33	5

Route Map - Late PM



Timetable - Late PM (17:20)

Bicester - Late PM (operated by Grayline coaches)		
Stop	Late PM	Zone
Abingdon School, coach park	17:20	-
Wootton, Head to Toe Salon	17:33	2
Cumnor Village, Abingdon Road, Kenilworth Road	17:37	3
Cumnor Village, Oxford Road, Glebe Road	17:39	3
Cumnor Hill, Colegrove Down	17:42	3
Cumnor Hill, Cotswold Road	17:44	3
Cumnor Hill, Arnolds Way	17:45	3
Botley, Elms Parade	17:47	3
North Oxford, Banbury Road, Five Mile Drive	17:54	3
Kidlington Sainsbury's, Sainsbury's bus stop, Bicester Road	18:00	3
Gosford, bus shelter, Miller & Carter, Bicester Road	18:01	4
Islip, Station Entrance, Bletchingdon Road	18:05	4
Bletchingdon, Oxford Road, St Giles	18:11	5
Kirtlington, Kirtlington Primary School, Heyford Road	18:15	6
Weston-on-the-Green, bus lay-by, The Ben Johnson public house	18:21	6
Wendlebury bus stop near The Lion Pub	18:24	5
Bicester, The Acorn public house	18:28	6
Bicester, Sainsburys, B4100 Manorsfield Road	18:31	6

Blewbury - Late PM (operated by Pearces coaches)		
Stop	Late PM	Zone
Abingdon School, coach park	17:20	-
Steventon, Steventon Village Hall	17:35	2
Milton Hill, The Packhorse Inn, Abingdon Road	17:38	3
Rowstock, roundabout bus stop, Reading Road	17:41	3
Harwell, High Street/Jennings Lane	17:43	3
Harwell, Wantage Road/Tyrells Close	17:45	3
Upton, Village Hall, Station Road	17:48	3
Blewbury, Blueberry public house, London Road	17:53	3
Blewbury, Bessels Way/Bessels Lea Road	17:55	3
East Hagbourne, Hagbourne Mill Farm	17:57	3
East Hagbourne, War Memorial bus shelter, New Road	18:00	3
Didcot, Aldi, Broadway	18:05	3
Didcot, Tesco Hadden Hill	18:07	3
Long Wittenham, The Plough Inn, High Street	18:15	3

Burford - Late PM (operated by Whites coaches)		
Stop	Late PM	Zone
Abingdon School, coach park	17:20	-
Appleton, Village Hall	17:32	3
Fyfield, Stones Farm, Netherton Lane	17:37	3
*Brighthampton, B4449 entrance to Malthouse Lane	17:50	3
Standlake, The Post Office, High Street	17:52	3
Standlake, St Giles Church, Standlake	17:54	3
*Cote, CrossRoads	17:55	4
*Aston bus stop High Street by Vicarage Close	17:57	4
*Bampton, Market Square	18:00	4
Witney, bus lay-by, Station Lane adjacent Sainsbury's	18:03	4
*Clanfield, Clanfield Tavern, Bampton Road	18:05	4
Witney bus stop Burford Road/Windrush Valley Road	18:08	4
Minster Lovell, The White Hart public house, Burford Road	18:12	4
*Lechlade, Market Place	18:22	6
Burford, Oxford Road A40 lay-by SE bound	18:25	6

^{*}These stops are covered by the Bampton Shuttle, also operated by Whites coaches.

Central Oxford - Late PM (operated by Pearces coaches)		
Stop	Late PM	Zone
Abingdon School, coach park	17:20	-
Oxford, Waitrose, Botley Road (not served whilst Botley Road Bridge closed for Railway Station development)	17:48	3
Oxford, Ox statue, Oxford Railway Station	17:52	3
Oxford, Randolph public house Hotel, Beaumont Street	17:56	3
Oxford, Keble Road, Banbury Road	17:58	3
Oxford, Banbury Road bus stop between Park Town, Norham Road	18:02	3
Oxford, Banbury Road, St Margarets Road	18:04	3
Oxford, Banbury Road, bus shelter Linton Road, Bardwell Road	18:06	3
North Oxford, Banbury Road, Lathbury Road	18:08	3
North Oxford, Costa Coffee, near Oakthorpe Road	18:09	3
North Oxford, Banbury Road South Parade	18:10	3
North Oxford, Banbury Road/Hamilton Road	18:11	3
North Oxford, Banbury Road opposite Squitchey Lane	18:14	3
North Oxford, Banbury Road opposite Davenant Road	18:16	3

Stop	Late PM	Zone
Abingdon School, coach park	17:20	-
Drayton, High Street by Halls Close	17:33	2
Sutton Courtenay, Brook Street, opposite Chapel Lane	17:36	2
Sutton Courtenay, The George & Dragon public house	17:37	2
Appleford, Village Centre	17:40	2
Brightwell, telephone box, Greenmere	17:52	3
Wallingford, Wantage Road, Sinodun Road	17:57	4
Wallingford, Unwins Shop, St Johns Road	17:58	4
Wallingford, Hospital Entrance, Reading Road	18:00	4
Woodcote, Village Hall	18:10	5
Crays pond, CrossRoads bus stop	18:12	5
Whitchurch Hill, The Sun public house bus stop, Hill Bottom	18:15	5

Timetable - Late PM (17:20)

Goring - Late PM (operated by Pearces co	paches)	
Stop	Late PM	Zone
Abingdon School, coach park	17:20	-
Dorchester bus stop before Linnet Close, A415 junction	17:38	3
Dorchester, High Street / Martins Lane	17:39	3
Benson Marina, A4074	17:43	3
Crowmarsh, The Street, Lane End	17:54	4
North Stoke, CrossRoads	17:59	4
South Stoke, B4009, Cross Keys Road	18:03	4
Cleeve bus stop near garage	18:07	5
Goring & Streatley Station	18:12	5

Faringdon - Late PM (operated by Ellisons coaches)		
Stop	Late PM	Zone
Abingdon School, coach park	17:20	-
Tubney, Abingdon Road	17:37	2
Kingston Bagpuize, scout hut, Faringdon Road	17:48	3
Southmoor, Cross Roads garage	17:49	3
Southmoor, Beggars Lane	17:51	3
Buckland, A420 bus stop near Gainfield Turn	17:56	4
Carswell bus stop by Golf Club on A420	18:00	4
Faringdon, Waitrose bus stop, A417 Park Road	18:08	5
Faringdon, Station Road (opposite Swan Pub / Faringdon Brewery)	18:09	5
Faringdon bus stop Coxwell Road/Highworth Road	18:10	5
Faringdon bus stop Coxwell Road/Fernham Road	18:11	5
Watchfield, Co-op Shop, Majors Road	18:20	6
Shrivenham bus stop, High Street near Barrington Arms	18:23	6
Swindon, bus lay-by, A420 Oxford Road near Sainsbury's	18:33	6
Swindon bus stop, McDonald's Green Bridge	18:43	7

Lower Shiplake - Late PM (operated by Whites coaches)		
Stop	Late PM	Zone
Abingdon School, coach park	17:20	-
Henley bus stop, Old White Horse public house, Fairmile	18:00	6
Henley, Savills, Bell Street	18:08	6
Henley, Railway Station	18:11	6
Henley bus stop opposite Tesco Superstore near Jet garage	18:13	7
Lower Shiplake, The Cross bus stop	18:15	7
Shiplake, Shiplake College	18:17	7

Newbury - Late PM (operated by Baileys coaches)		
Stop	Late PM	Zone
Abingdon School, coach park	17:20	-
Worlds End, coach & Horses public house	17:45	5
Chieveley, High Street, Church Lane	17:50	5
Donnington, The Chase, Whitefields Cottages	18:01	6
Donnington, Donnington Square	18:02	6
Newbury, Old Hospital lay-by, Andover Road	18:12	6
Washcommon, Falkland War Memorial	18:15	7
Woolton Hill, Infant School, Church Road	18:22	7
Tothill, A34 Tot Hill Services	18:26	7

Thame - Late PM (operated by Plastow	vs coaches)	
Stop	Late PM	Zone
Abingdon School, coach park	17:20	-
Boars Hill, Fox Lane, Lincombe Lane	17:36	3
Boars Hill, Foxcombe Road, Brumcombe Lane	17:37	3
Hinksey, Hinksey, A34 Interchange	17:40	3
Abingdon Road bus stop opposite Canning Crescent	17:42	3
Iffley Turn, Henley Avenue, Iffley Turn	17:45	3
Cowley, Swan public house bus stop	17:50	3
Holloway bus stop, St Francis Court	17:55	3
Headington, Post Office, London Road	18:00	3
Headington, London Road Demop Unisex Hair Salon	18:04	3
Risinghurst bus stop A40, near Collinwood Road	18:06	3
Sandhills bus stop A40, near Park & Ride	18:08	3
Wheatley bus stop, London Road, Ambrose Rise	18:15	4
Tiddington bus stop Fox public house, Oxford Road	18:20	4
Thame, Oxford Road/Sycamore Drive	18:28	5
Thame, Town Hall	18:30	5

Twyford - Late PM (operated by Baileys coaches)		
Stop	Late PM	Zone
Abingdon School, coach park	17:20	-
Clifton Hampden bus stop opposite Village Hall	17:40	2
Berinsfield, A415 bus lay-by near roundabout	17:43	3
Benson , Benson Marina, A4074	17:47	4
Nuffield bus stop opposite Crown & Thistle public house	17:55	5
Nettlebed bus stop, Village Green	17:58	5
Bix bus stop A4130 Rectory Lane	18:00	6
Lower Assendon, Fairmile bus stop	18:01	6
Henley, Bell Street near Savills	18:04	6
Henley, Remenham Row, A321 Wargrave Road	18:07	6
Wargrave bus stop, Willow Lane	18:13	7
Wargrave bus stop, Woodclyffe Hall, High Street	18:14	7
Twyford bus stop, Wargrave Road A321	18:19	7
Sonning, opposite Wee Waif pub, Old Bath Road	18:23	7
Sonning, opposite Suttons business Park, A4 London Road	18:28	7

Timetable - Late PM (17:20)

Upper Basildon - Late PM (operated by Baileys coaches)		
Stop		Zone
Abingdon School, coach park	17:20	-
Cholsey, Wallingford Road, Caps Lane	17:55	4
Cholsey, The Morning Star, Papist Way	17:57	4
Moulsford bus stop opposite recreation ground	18:03	4
Streatley, Wallingford Road, Cleeve Court	18:06	4
Streatley bus stop, High Street (Facing Bull public house)	18:08	4
Lower Basildon, Hook End Lane	18:14	5
Lower Basildon, Park Wall Lane	18:16	5
Pangbourne bus stop lay-by, Dudley Singleton Estate Agents	18:18	5
Pangbourne bus stop bottom of Pangbourne Hill		5
Upper Basildon, The Church	18:28	5
Upper Basildon, Emery Acre	18:30	5

Woodstock - Late PM (operated by Whites coaches)		
Stop	Late PM	Zone
Abingdon School, coach park	17:20	-
Eynsham, Acre End Street	17:45	4
Eynsham, Witney Road, Old Witney Road	17:50	4
Wroslyn Road, Oxfordshire Yeoman public house	18:00	4
Wroslyn Road, near Witney Road	18:03	4
Sportiff Citroen & Suzuki, A4095 Witney Road	18:08	4
Cock Inn public house, Church Walk	18:12	4
Stonesfield bus stop, Combe Road	18:15	5
A44, Duke of Marlborough public house	18:20	5
Blenheim Palace, opposite main gates	18:25	5
Bladon bus stop, White House public house, A4095 Grove Road	18:30	5

Hendred - Late PM (operated by Baileys coaches)			
Stop	Late PM	Zone	
Abingdon School, coach park	17:20	-	
Frilford Heath, Dog House Car Park, Faringdon Road	17:34	2	
Frilford Heath, Golf Club Entrance, Oxford Road	17:35	2	
Frilford bus stop, Frilford CrossRoads, A338/A415	17:37	3	
East Hanney, bus shelter, Black Horse public house	17:41	3	
Grove, Tesco Metro, Millbrook Square, Main Street	17:48	3	
Wantage, Grove Road, Barclays Homes Old Dairy Farm	17:51	3	
Wantage, Denchworth Road, Witan Way bus stop	17:53	3	
Wantage, King Alfred School Centre Site Portway	17:57	3	
Wantage, The Lord Nelson public house, Charlton Road	18:01	3	
Ardington, bus shelter High Street, Church Street	18:06	3	
Ardington bus stop Home Farm, The Rickyard	18:08	3	
West Hendred, The Hare public house	18:11	3	
East Hendred, The Plough public house, Orchard Lane	18:13	3	

Stokenchurch - Late PM (operated by Plastows coaches)			
Stop	Late PM	Zome	
Abingdon School, coach park	17:20	-	
Benson, The Three Horseshoes public house, Oxford Road	17:55	4	
Britwell Salome, Red Lion public house, B4009	18:05	4	
Watlington, Brook Street, Barn Acre	18:10	5	
Watlington, Shirburn Street, Love Lane	18:15	5	
Lewknor, B4009 Lewknor tube stop	18:20	5	
Stokenchurch bus stop, Kings Hotel, Oxford Road	18:30	6	

Woolhampton - Late PM (operated by Baileys coaches)			
Stop	Late PM	Zone	
Abingdon School, coach park	17:20	-	
Compton, Fairfield	17:50	4	
Hampstead Norreys, by steps	17:54	5	
Hermitage, Hermitage Primary School, B4009 Hampstead Norreys Road	18:01	5	
Hermitage bus stop By Village Hall	18:02	5	
Curridge bus stop B4009 Curridge Turn	18:04	5	
Cold Ash, Village Hall	18:09	6	
Thatcham, A4, Wiltshire Tyres, Health Centre	18:14	6	
Thatcham bus stop Francis Bailey School, A4 London Road	18:18	6	
Woolhampton, The Angel public house, A4 Bath Road	18:25	6	

Lambourn - Late PM (operated by Baileys coaches)		
Stop	Late PM	Zone
Abingdon School, coach park	17:20	-
West Ilsley, All Saints Church, Main Street	17:45	4
East Ilsley, Broad Street, Duck pond	17:50	4
Stockcross, bus lay-by near the Post Office	18:00	6
Wickham Heath bus stop	18:04	6
Boxford, The Bell public house	18:08	6
Welford, CrossRoads	18:12	6
Weston bus stop by telephone box	18:14	6
Great Shefford bus stop, The Great Shefford public house	18:20	6
East Garston, bus lay-by	18:25	6
Eastbury bus stop, The Plough Inn	18:30	6
Lambourn bus stop, The Square	18:40	6

Reading - Late PM (operated by Baileys coaches)		
Stop	Late PM	Zone
Abingdon School, coach park	17:20	-
Burcot, Chequers public house	17:45	3
Shillingford, long lay-by, Oxford Road	17:51	3
Stoke Row, Cherry Tree public house	18:17	5
Peppard Common, Unicorn public house, Colliers Lane	18:19	6
Peppard Common, Peppard stores, Stoke Row Road	18:22	6
Sonning Common, Murco garage, B481	18:24	6
Sonning Common bus stop, Wood Lane, Kennylands Road	18:26	6
Emmer Green, pond bus stop	18:37	6
Caversham Heights, Highmoor Road, Kidmor Road	18:40	6
Caversham, Hemdean Road, library bus stop	18:45	6
Reading, Reading Station, Greyfriars Road bus stop FG	18:52	6

Fares

Please note: One way fares will be charged at 60% of the return fare.

	Michaelmas	Lent	Summer
Zone 1	£478.22	£360.50	£397.28
Zone 2	£514.08	£387.54	£427.08
Zone 3	£585.81	£441.61	£486.68
Zone 4	£657.54	£495.69	£546.27
Zone 5	£729.28	£549.76	£605.86
Zone 6	£801.01	£603.84	£665.45
Zone 7	£872.74	£657.91	£725.05
Zone 8	£944.47	£711.99	£784.64



Terms & Conditions

- 1. This agreement is made between all Joint Bus Service passengers, their parents and Abingdon School and St Helen and Katharine in order to provide safe, comfortable and civilised journeys for all passengers.
- 2. Arrangements for students' journeys to and from the schools are the responsibility of their parent(s) or guardian(s). To assist with managing this responsibility, the schools use the Joint Bus Service (JBS).
- 3. The JBS is a collaboration between Abingdon School and St Helen and St Katharine and is managed on their behalf by a company called Vectare. A small number of students from The Manor Preparatory School and The Unicorn School also use the JBS.
- 4. Parents are responsible for their child prior to boarding the JBS in the morning and after alighting the JBS in the evening. The schools are responsible for seeking to ensure that students are conveyed safely and efficiently.
- 5. Travel on the JBS must be arranged in advance online via jbs.vectare.co.uk and paid through the school's termly bill. Travel is subject to seat availability.
- 6. A JBS booking will automatically roll to the next academic year and be charged via the termly bill. 18. All JBS passengers must accept, without question,
- 7. If a parent no longer wishes for their child to use the JBS they should give notice via the 'Contact Us' form on jbs.vectare.co.uk. One full term's notice (as defined in the school's parent contract) must be given otherwise a term's JBS fees in lieu of a full term's notice will be charged.
- 8. Any change in JBS prices will be notified with at least a full term's notice. Any changes are usually notified at Easter to take effect the following September.
- 9. Each passenger will be added to a bus list detailing 20. Failure to comply with any of these conditions the route they travel, their bus stop and what travel has been paid for. Their name will appear on a list which can be checked by the driver.
- 10. Users of the JBS are generally required to 'tap on/ tap off' the bus using a system provided by the JBS such as a 'contactless' ID card or QR code.

- 11. If you wish for your child to use the JBS on an ad-hoc basis, or to vary the details of their bus travel as a one-off, this should be done via ibs.vectare.co.uk. A charge is levied per single journey for individual trips depending on location.
- 12. Bookings on the JBS are non-refundable in the event of a student failing to travel.
- 13. No student is permitted to travel on the JBS if not pre-booked for that route. Students who travel on the JBS without pre-booking online will have a standard fare of £20 added to their account for each trip taken.
- 14. Students must travel on the JBS in full school uniform or school sportswear (except on approved non-uniform days).
- **15.** Students should be at the bus stop five minutes before the scheduled time of departure to ensure they do not miss the service
- 16. Except when embarking or disembarking, all passengers must remain seated with their seat belts fastened correctly.
- 17. Good conduct is required at all times. Shouting, use of foul language, dropping litter, playing music, or any other misbehaviour is strictly forbidden.
- the authority of a member of staff, transport company official or bus monitor who may give any reasonable instruction such as to pick up litter, desist from certain actions or to move to a different seat.
- 19. The JBS aims for 95% of journeys to operate within the transport industry window of tolerance of one minute early to five minutes late, however timings may vary due to traffic conditions or unforeseen circumstances. Drivers will not wait past the scheduled departure time.
- may result in disciplinary action, including temporary or permanent withdrawal of permission to use the JBS.

1. What happens in the case of severe weather?

In the event of severe weather, all parents will receive a communication, from Vectare, prior to 06:45. This will be posted on jbs.vectare.co.uk and an email and text message will also be sent.

The bus operators will take the decision whether to allow a bus to start on a route, and then it is the driver's responsibility whether they can continue along all sections of the route. They will endeavour to deliver safely as many students to school as possible. There will be staff available to receive them

2. What happens if my child has left something on a

In the event that a personal item is left on the bus. A Lost Property form can be completed at ibs.vectare.co.uk. This will automatically contact the relevant coach operator, before we come back to vou.

It is possible that the item may have already been returned to the appropriate school by the coach driver. Lost Property for Abingdon School is returned to the Bursary at St Helen's and then collected by the Porters and taken to Faringdon Lodge.

Please note that due to the scheduling of coaches used on our network it may not always be possible to return things to the school immediately. Providing items are found, our coach operators will endeavour to get them back to your school at the earliest opportunity. If items are lost on a Friday evening it may not be possible to recover them until Monday/Tuesday due to limited staffing in place over the weekend.

3. What happens if my child misses a coach?

Every attempt will be made to ensure all students catch their designated coach but in the unlikely event that a student misses one of our late departure coaches from Abingdon School the following procedures apply:

- Students will be sent to Park Lodge Reception (closes at 18.00) where staff will contact parents/ guardians/emergency contacts.
- It is the parents/guardians/emergency contacts responsibility to make arrangements to collect any student who misses their bus.
- If a student's parents are unable to arrive by 18:00 or should staff be unable to contact parents/guardians/emergency contacts by 17:30, arrangements will be made to transfer the student to the Abingdon School Sports Centre (staffed and open into the evening) to await collection.

For St Helen and St Katharine, should a child miss the 16:20 service they will be taken to Reception and JBS will contact the parent. It may be possible to accommodate them on the later service from Abingdon School at 17:20 (subject to capacity).

4. Will my child have to stand on the coach?

Students must sit in seats throughout the journey and not move about the coach whilst the vehicle is in motion. All students will have a seat onboard. Prefects will carry out seat belt checks on every trip and students must comply with their request to put seatbelts on. Failure to comply with this requirement could result in a student being removed from the bus. In these circumstances refunds would not be available.

Seats at the front of the bus, nearest the driver. must be kept free for students from The Manor Preparatory School and The Unicorn School on the morning and 16:20 services.

5. What luggage can my child take on the coach?

Students are welcome to take reasonable luggage onboard the bus. This would normally include one sports bag, and a holdall bag. Items such as bicycles, kayaks and other oversized items are not allowed onboard the service.

All students are reminded that emergency exits should be kept clear at all times and the luggage is the responsibility of students.

All coach lockers must be opened or closed by the driver. Passengers must wait for the driver to disembark before boarding or disembarking so that the driver can attend to the locker promptly.

6. What happens if there are delays to the JBS?

There will be occasions when there are delays. Where possible, we will make you aware of delays by text message and via the ibs.vectare.co.uk

From October half-term, we are hoping to enable vehicle tracking for parents, so they are able to see the live location of the service.

In the event that the operator is unable to access one or several route stops (whether it be on the inward or homeward journey) as a result of an emergency Road closure, they will make every effort to collect or drop students at the nearest available stop.

7. Is there a sibling discount?

Where one or more children are travelling on the same journey, from the same location, and on the same regular travel bus pass, a discount is provided. Second child; 15%. Third and subsequent children; 75%.



